

# **Hudson River PCBs Superfund Site**

## **Project Updates**

May 26, 2022



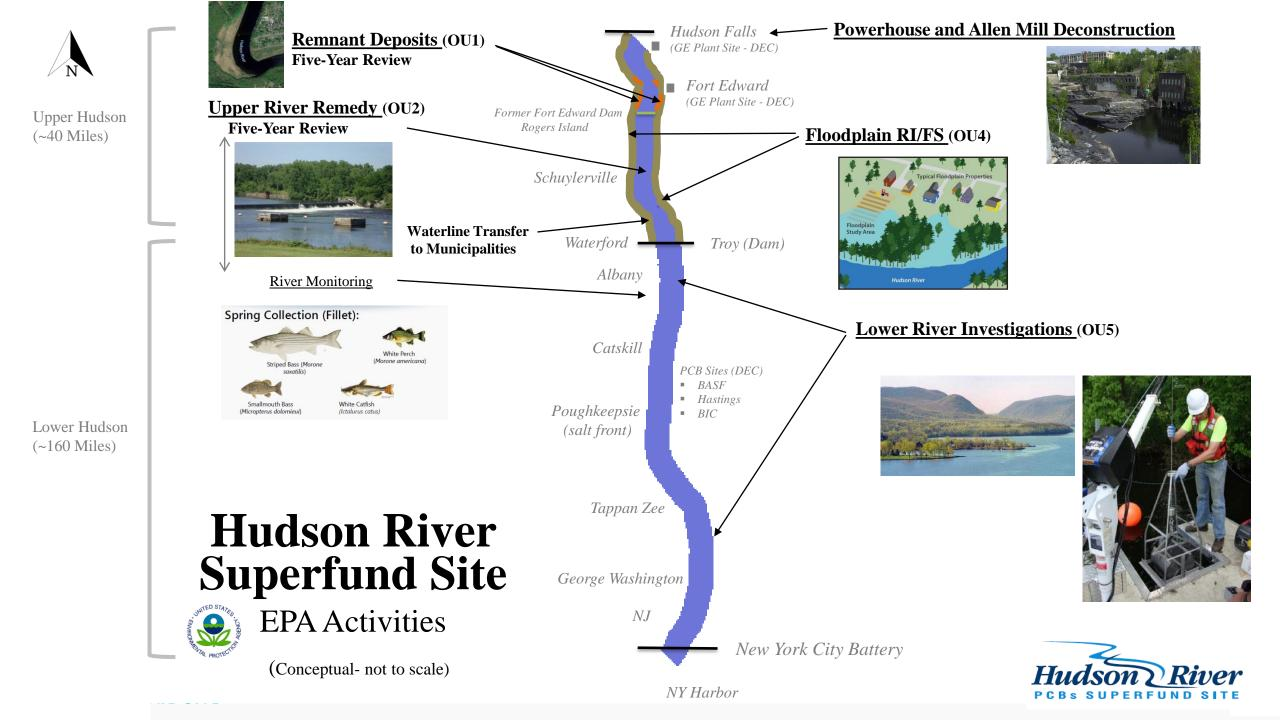


## Hudson River – EPA Updates



- Powerhouse/Allen Mill deconstruction (legal agreement, work plans, schedule)
- Status of the fish and sediment data analysis
- Ongoing Five-Year Review (3rd review) schedule and next steps
- Lower River sampling & investigations
- Upper River long-term monitoring (GE work plans including upcoming Beryllium-7 surface sediment sampling)
- Floodplain Remedial Investigation/Feasibility Study (2021 data collection, Old Champlain Canal sampling, next steps and schedule)
- Other items





#### **Powerhouse and Allen Mill Deconstruction**

Story Protection

- Niagara Mohawk Power Corporation (NMPC) property owner
- Powerhouse structure is condemned needs to be deconstructed
  - GE Hudson Falls contamination migrated to the NMPC property
  - o Disturbance during deconstruction and/or further building deterioration has potential to cause a release to the river
    - Extensive river monitoring planned
  - o GE has conducted additional studies concerning PCBs adjacent to buildings
  - o Recently revised deconstruction and monitoring plans under review by agencies
- EPA is requiring that the removal action activities be done with EPA oversight
  - Parties continue discussions on the legal agreement
  - Monitoring and precautionary planning measures will be required
  - EPA will be the lead agency
    - EPA coordinating with other agencies (DEC, DOH and USACE)
    - Challenging schedule (low flow in river July to October)
    - Documents to be made available
      - $\circ~$  Summary of work
      - o Environmental monitoring plan
      - $\circ~$  Community air monitoring plan
    - Continue to update CAG on progress of the work



Former GE Hudson Falls Plar

Da

# Allen Mill

## Hudson River

Powerhouse

(low flow condition)



- Laboratory data turn-around time delayed due to supply chain and COVID
  - National delays not specific to Hudson project
- Fish data was prioritized ahead of the sediment data
- Data needs to be carefully reviewed given the complexity of PCB analysis
  - Several steps in the process including the selection of representative samples for congener analysis (5% of fish and 8% of sediment)
- As required, the fish and sediment data are under detailed review by GE and their consultant prior to it being provided to the agencies
- EPA anticipates receiving the data in the near future
- EPA will present the data at the next CAG meeting
  - EPA needs about 6 weeks to review the data and prepare presentation materials



#### Five-Year Review (FYR) – anticipated timeline



- FYR is underway public notice issued in April
- 2021 data delay may extend schedule
  - $\,\circ\,$  Analysis will be conducted as data is received
- FYR team formation
  - Similar approach to last FYR (3 to 5 meetings cover data analysis) including agency and CAG participation
- Report expected in November December
  EPA anticipates opportunity for public common
  - EPA anticipates opportunity for public comment
- Complete FYR early 2023 (signed final document)



#### Lower River - Investigations (OU5)



- 160-mile portion of Superfund site
  - $\circ~$  22 miles along west shore in NJ
  - Saltwater front near Poughkeepsie
  - Complex system tidal estuary
- Literature and data review
  - $\circ~$  Very limited data available to evaluate changes over time
  - Current fish data shows slow or no PCB decline moving downstream (some fish recovery in Albany/Troy area)
  - $\circ~$  Other contaminants will be evaluated
- Anticipate an agreement with GE to collect additional data
  - $\,\circ\,\,$  Discussions on the agreement continue between EPA and GE

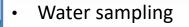


#### **Schedule Overview – preliminary**



2023 -

2024



•

- Sediment collection recently deposited (surface) including in tributaries
- Fish sampling based on availability of species
  - salt and freshwater species
  - migratory, local and forage fish
  - blue crab
- Sediment collection area of fish stations (near surface)
- Fish sampling follow-up round as needed
- Develop scope of work for deeper sediment sampling
- Evaluate water data and need for additional sampling

• Sediment collection – cores – deeper samples to evaluate sediment deposition over time (locations will be determined based on all available sediment data)

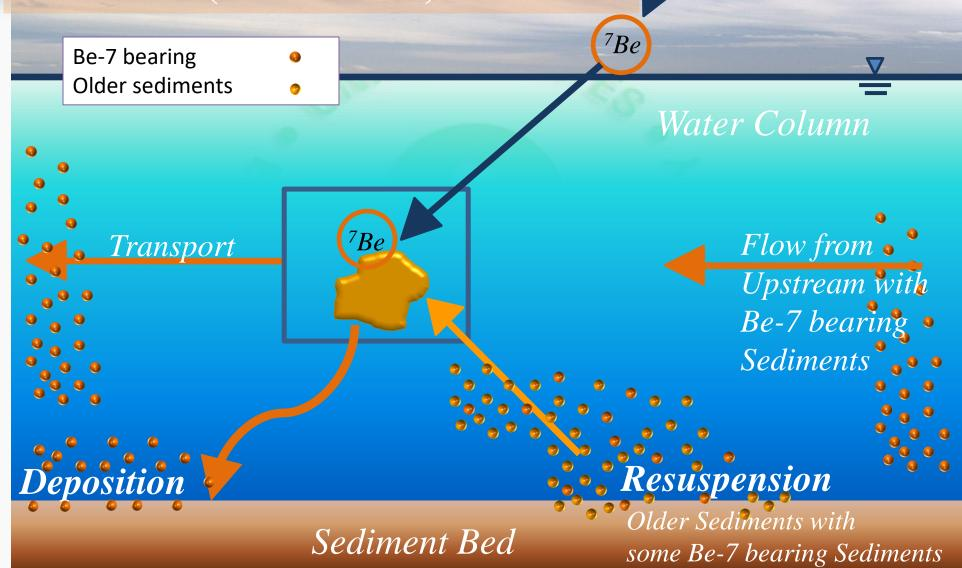
- Data will inform decision making
- Evaluate data develop next steps additional investigations



- Purpose: Collect surface sediment samples that represent recently suspended and deposited sediment and analyze for Beryllium-7 (Be-7)
  - Be-7 is an element with a short half-life (53 days) from the atmosphere that mixes into soil and sediment during rainfall events
  - Be-7 can be detected after periods of high rainfall in the spring, and attaches to fine-grained sediments that have been recently resuspended and deposited
  - Be-7 samples allow EPA to measure PCBs in sediments that have been recently suspended, transported, and deposited within the last 6 to 9 months
  - The program supports monitoring the decline of Hudson PCBs over time



Particle Reactive Be-7 adheres to suspended fine grained sediments (as do PCBs) Atmospheric Deposition to Watershed



#### **Beryllium-7 Bearing Sediment**

#### Program:

• 90 samples to be collected for Be-7 analysis (30 per River Section)

 $\circ$  Re-occupying subset of 2021 locations

- $\odot$  Locations selected in areas anticipated to be depositional
  - Multiple lines of evidence used in sample selection (i.e. field data, river dynamics etc.)

 $\odot$  Top 2 cm of sediments will be collected

 Be-7 will be measured - but may not be detected in all samples (goal is 50% detection rate)

 Data will be evaluated and additional analysis of PCBs completed on the top 2 cm samples if needed







#### **Floodplain Comprehensive Study**

- Comprehensive Study assess the risk PCB contamination poses to human health and the environment
- 43-miles (Hudson Falls to Troy)
  - ~ 5,500 acres (1,800 properties)
  - $\circ$  Sampling more planned
    - > 10,000 soil/sediment samples
    - Water and some biota (earthworms)
- Logistically challenging access to properties
  - Close communication with property owners and local officials
- Risk assessment ongoing initial screening level assessments underway
- Where are the PCBs? more upstream and closer to the river
- Areas of river bottom exposed when water levels drop are being assessed







#### **Floodplain Comprehensive Study**

- Actions taken to address immediate threats to human health (>10ppm PCBs)
  - Topsoil with grass or gravel covers (50 areas 2 this season)
  - Signage along trails and less frequently used areas (26 areas)
  - Areas are inspected and maintained on regular basis
- Ongoing sampling
  - Multiple rounds in past years and more this year
    - Flood mud samples collected to assess impacts from flood events
    - Sampling to better understand spatial distribution and variability of PCBs in soil
    - Human use areas EPA in collaboration with DEC/DOH continue to identify these areas as property use along the river changes
- Areas regularly used by people have been prioritized for sampling
- Sampling associated with community projects are also prioritized







#### Focused Sampling – near river edge



- Some challenges associated with fully understanding PCB distribution near the edge of a river
- Important for risk assessments
- Sampling effort on 11 select properties
  - November 2020 December 2021
  - $\circ~$  Many individual samples collected on each property
- Data under EPA review



#### **Use Area – recent sampling**





- Additional frequently used areas within the floodplain were identified for sampling
- Samples collected September October 2021
  - 29 locations (90 samples)
- Five properties
  - $\,\circ\,$  Two residential and three public
- PCB results to be mailed to property owners
- Additional sampling will be conducted as new use areas are identified



#### **Old Champlain Canal - overview**



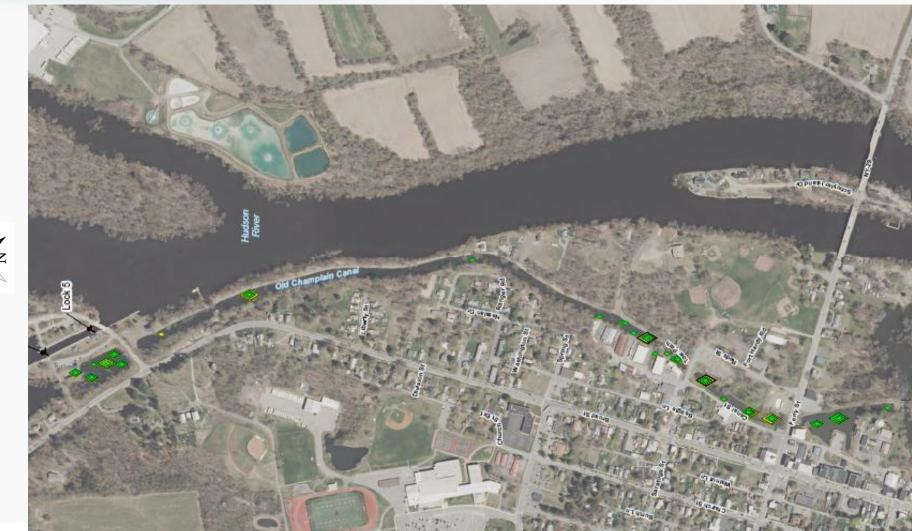
- Town/Village have long-term recreational and economic development plans for the Old Champlain Canal
- EPA coordinated sediment sampling program with DEC and DOH
- Initial sampling of the Canal was conducted in 2012 and 2017
- Focused sampling was conducted in 2019 and follow-up sampling completed in late 2021
- Total of 43 locations and 68 samples from the canal
- All data analysis is complete
- GE recently provided the data report to EPA and it is under review





#### **Old Champlain Canal – sample locations**









#### **Next Steps and Other Items**



- <u>Five-Year Review</u> 3<sup>rd</sup> Five Year Review (Remnant Sites and Upper River Remedy) is underway
  - Follow-up with FYR team
- Lower River continue discussions with GE (and other parties) for Lower River investigations
  - Support CAG with additional membership/representation
  - More to come on this work!
- <u>Powerhouse/Allen Mill deconstruction</u> continue discussion with NMPC and GE about the removal agreement and continue document review. Continue to update CAG and make documents available
- <u>Floodplain Comprehensive Study</u> move forward with risk assessments and conduct further data gap sampling/analysis
  - EPA is continuing to coordinate our efforts (on sample-by-sample basis) with DEC/DOH
- <u>Waterline</u> transfer of waterline to municipalities
- <u>Habitat</u> continue close coordination with DEC on habitat surveys and response actions
  - Possible future CAG agenda topic
- <u>Upper River</u> review and establish long-term monitoring programs
  - Work plan comments are being compiled and will be sent to GE soon



# **Questions**?



